Four Lakes Task Force

Gladwin and Midland Counties' Delegated Authority of the Four Lakes Special Assessment District

October 5, 2021, Board Meeting



Agenda

- . Call to Order
- Approval of Agenda
- Approval of June 1 Board Meeting Minutes
- . Consent Agenda
 - a. Whistleblower protection
 - b. Retention policies
 - c 2022 Board calendar
- **II.** Slate of Board Members
 - The Governance Committee recommends the current slate of Board members to be elected at the December meeting
- Progress Against 4 critical issues

- VII. Progress on Recovery
 - a. Stabilization of Dams
 - b. Lake Debris and Erosion
- vIII. Recovery Plan Review
 - a. Lake Recovery Plans
 - Environmental Restoration Plans
- IX. Other Business
 - a. Upcoming Meetings
 - b. New Business
- VII. Public Comment
- vIII. Adjourn

Critical Issues

In its <u>Restoration Plan</u>, FLTF identifies four critical issues that are vital to successfully restore the lakes.

- 1. FLTF needs to acquire at least \$10 million from outside the SAD by early 2022. In the next three years, approximately \$250 million will need to be funded for restoration.
- 2. Environmental recovery on Wixom and Sanford lakes is significant, and FLTF is engaged with EGLE to get state acceptance of the restoration plan, and then identify funding sources.
- 3. A fair and consistent methodology for the assessment of property owners of the Four Lakes Special Assessment District (SAD) needs to be put in place to attract funding and assure there are financial means for long-term operations and maintenance.
- 4. Flood studies must be completed, and capacity designs must be acceptable to the state to move forward with the completion of engineering.

Funding - Major Projects Underway

Project Area	Project Costs	Spending
Project Area	2021-2023	Spend to Date
Dam Stabilization	\$30,573,000	\$6,455,485
Edenville	\$11,355,000	\$3,237,451
Sanford Dam	\$11,902,500	\$390,337
Smallwood and Secord	\$1,803,000	\$1,649,943
Erosion Stabilization and Debris Removal	\$14,850,000	\$2,759,658
EWP Eligible Erosion Projects	\$6,550,000	\$2,693,551
Non-EWP Eligible Erosion Projects	\$0	\$0
Bottomland Debris Removal	\$5,300,000	\$13,126
Bottomland Sediment Removal	\$2,000,000	\$0
Downstream Debris Removal	\$1,000,000	\$0

Note: current project estimates- some projects run over multiple years and this is intended only to illustrate the projects being discussed not to provide final budget.

Progress Report – Secord and Smallwood

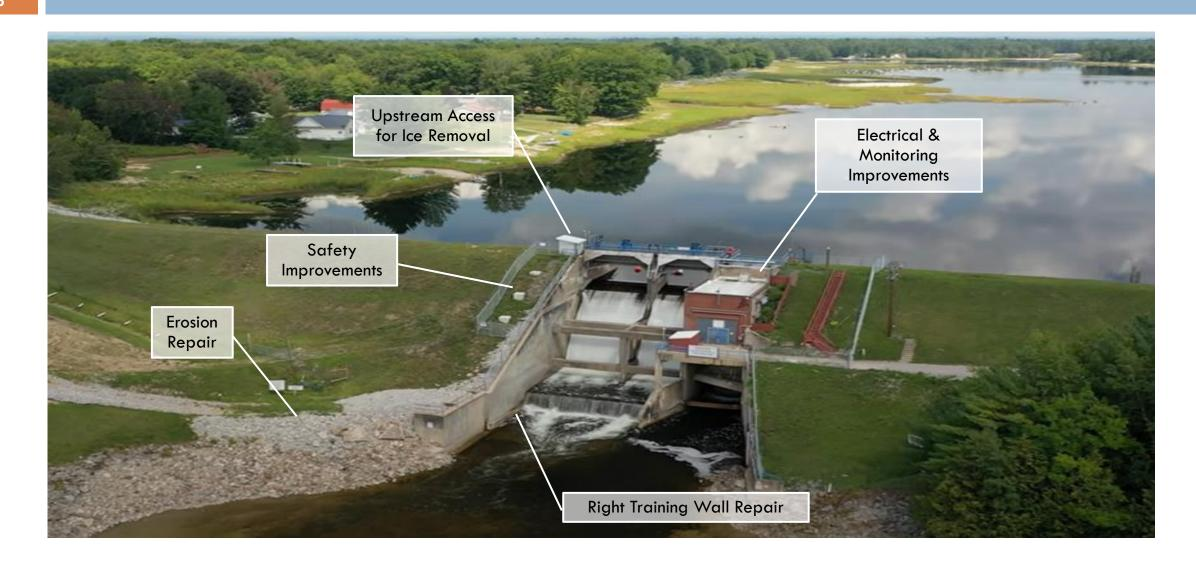
Secord and Smallwood Dam

- Post May 2020 Flood Inspections complete
- Winter 2021 Interim Measure Repairs (record drawings April 2021)
- 30% Design Drawings (IDF Upgrades)
- Subsurface Investigations
- Design Storm -PMP/PMF/RIDM
- 60% Designs Underway

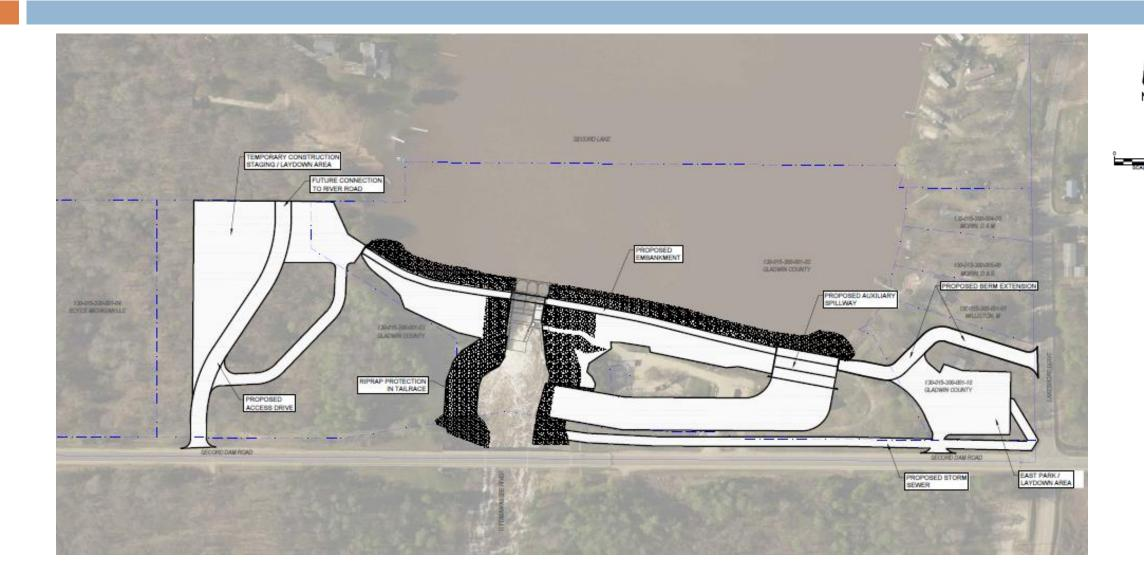
Next steps

- EGLE Permit Application Submit December 2021
- Safety Booms Complete in Summer 2022


Secord Dam - Recovery



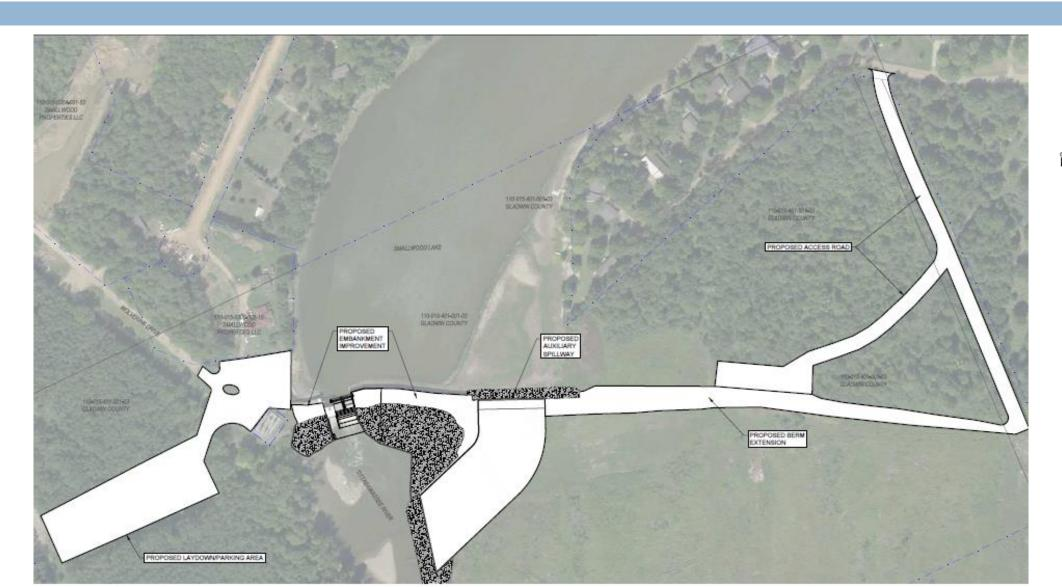
Secord Restoration - Site Plan



Smallwood Dam - Recovery



Smallwood Restoration - Site Plan






Secord and Smallwood Restoration Planning

	Secord/Smallwood Lake Restoration - Timeline/Comp	letion Statu		202	21			20)22			202	3 _			20	24			20	25 _			20	26
	Action	% Compl	Q1	Q2	Q3	Q4	Q1	Q2	Q3	Q4	Q1	Q2	Q3	Q4	Q1	Q2	Q3	Q4	Q1	Q2	Q3	Q4	Q1	Q2	Q3
on	Design Criteria Development	100%																							
Construction	Data Collection & Base Mapping	95%																							
str	Risk Based Analysis & Spillway Capacity Design	60%																							
Ö	60% Engineering Design Submittal	40%																							
oð	90% Engineering Design Submittal	0%					i																		
ering	100% Complete Engineering Plans	0%																							
eer	Utility Coordination & Relocation	0%																							
Engine	Issue Notice to Proceed with Construction	0%																							
Ë	Finish Construction & Fill Lake	0%																							
	Submit Prelim. Special Assessment Roll & Eng. Report to USDA	10%																							
	USDA Approval & Obligation of Funds	0%																							
Financing	Submittal of Final Plans and Bidding Documents	0%																							
<u> </u>	USDA Approval to Bid Project - Based on Final Plans & Permits	0%																							
Ĕ	Bid Opening & Final Computation of Cost	0%																							
	USDA Closing Submittal	0%																							
	USDA Notice to Proceed & Preconstruction Meeting	0%																							
	Assessment Methodology Development and Communication	0%																							
Ħ	Special Assessment Hearing for Assessment Roll	0%																							
sme	County Board Vote to Approve Roll	0%																							
ess	Complete SAD Appeal Process	0%																							
Ass	Operations Assessments on Winter Taxes	0%																							
	Capital Improvement Assessments on Winter Taxes	0%																	į						
20	Part 301 - Inland Lakes & Streams Impacts	15%																	{						
	Part 303 - Wetland Impacts	25%																							
	Part 31 - Floodplain Impacts	15%																							
environmental/Permitting	Part 315 - Dam Safety	15%																							
ral)	Part 365/Section 7 - Threatened & Endangered Species	60%																							
ע	Section 106 - Historic Preservation	90%																	1						
5	EGLE Permit Application Submittal	0%																							
2	Part 91 - Soil Erosion & Sediment Control Submittal	0%																	1						
i	EGLE Issues Permit	0%																							
_	Lea	end:		Curren	t Oual	rtor		Dlan [Duratio	n		Task Co	mnle	to/On	Schodu	ما		Falling	hehir	nd Sche	dule		Maior	Issue E	Encour

Progress Report – Edenville and Sanford

- Edenville Dam Interim Repair Tobacco River Side
 - Water Level Lowered (EGLE)
 - Rollway Removal and Sister Wall Construction (FLTF -Complete Winter 2021)
 - Safety Boom (FLTF Complete in Summer 2022)
- Edenville Dam Interim Repairs Tittabawassee River Side (FLTF)
 - Rollway removal complete
 - Downstream sediment removal Complete
 - Breach way I-wall berm Complete in Winter 2021
 - Embankment stabilization Complete in Summer 2022
- Sanford Dam Interim Repair
 - Spillway stabilization and breach closure currently in design/permitting phase
 - Start construction Fall 2021





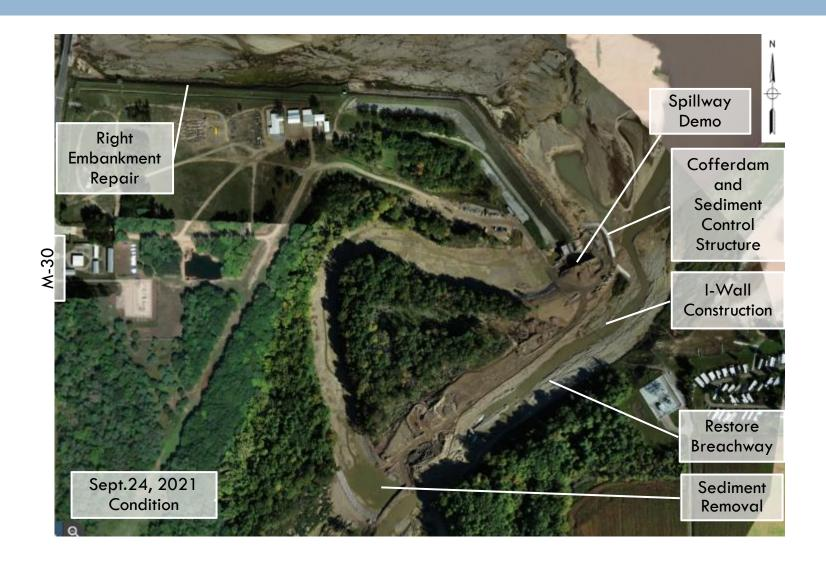




























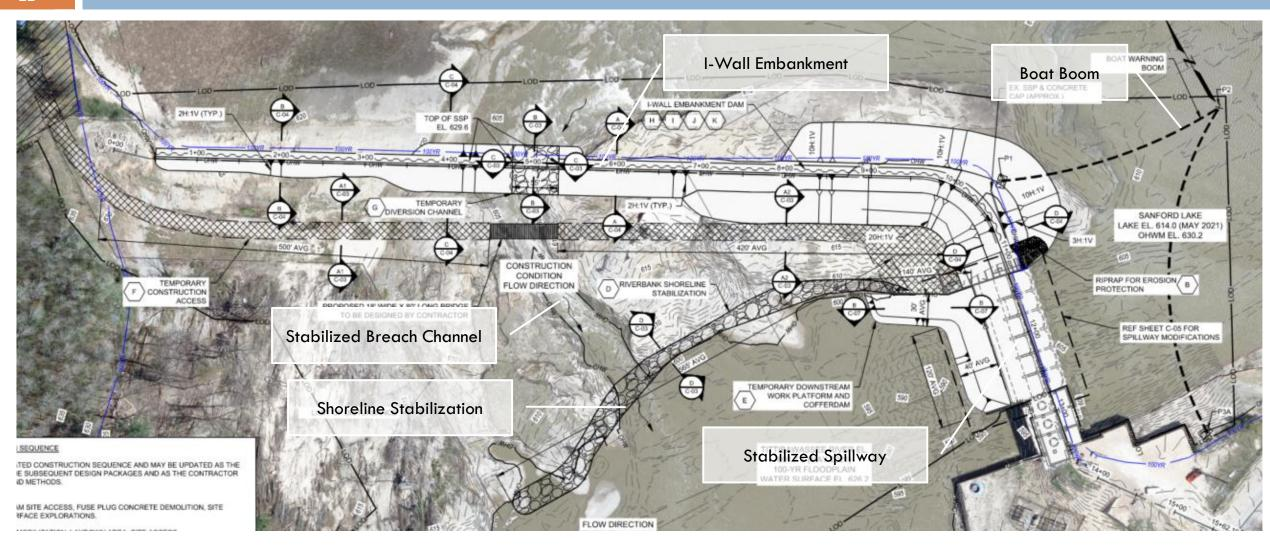




Edenville Restoration Planning

	Wixom Lake Restoration - Timeline & Completion Status			202	2021			20	22			2023			20	24			202	25			20	26	
	Action	% Compl	Q1	Q2	Q3	l _{Q4}	l _{Q1}	Q2	Q3	Q4 Q:	L Q2	Q3	Q4	Q1	Q2	Q3	Q4	Q1	Q2	Q3	Q4	Q1	Q2	Q3	Q4
<u> </u>	Edenville Phase I - Tobacco Stabilization	55%																							
Recovery Phase	Edenville Phase II - Edenville Stabilization	50%				•	i																		
A G	Edenville Dam - Debris Boom	10%					!																		
	Design Criteria Development	100%												1								:			
5	Data Collection and Base Mapping	60%					ı																		
Construction	Risk Based Analysis and Spillway Capacity Design	0%				<u> </u>																			
ıstrı	60% Engineering Design Submittal	0%				i I	ì																		
	90% Engineering Design Submittal	0%				!	l										- 1								
<u>ه</u>	100% Complete Engineering Plans	0%																				:			
eering	MDOT Coordination	10%				l	ı																		
Engine	Utility Coordination & Relocation	10%																							
듑	Issue Notice to Proceed with Construction	0%				i	i																		
	Finish Construction & Fill Lake	0%				l	!																		
	USDA Environmental Impact Assessment	5%																							
	Submit Prelim. Special Assessment Roll & Eng. Report to USDA	0%				I	I																		
	USDA Approval & Obligation of Funds	0%				i I	i																		
Financing	Submittal of Final Plans and Bidding Documents	0%				l	i																		
inan	USDA Approval to Bid Project - Based on Final Plans & Permits	0%				l	!																		
ш	Bid Opening & Final Computation of Cost	0%				I	<u> </u>																		
	USDA Closing Submittal	0%				I	I																		
	USDA Notice to Proceed & Preconstruction Meeting	0%				l 1																			
ŧ	Assessment Methodology Development and Communication	70%					i																		
essment	Special Assessment Hearing for Assessment Roll	0%				l	!										- 1								
sess	County Board Vote to Approve Roll	0%				i I	! !																		
- A	Complete SAD Appeal Process	0%				I	ı																		
Special	Operations Assessments on Winter Taxes	0%				! !	! !																		
s,	Capital Improvement Assessments on Winter Taxes	0%				i	i																		
	Part 301 - Inland Lakes & Streams Impacts	0%					!							1											_
	Part 303 - Wetland Impacts	0%					<u>'</u>																		
in Section	Part 31 - Floodplain Impacts	0%					ı																		
į	Part 315 - Dam Safety	40%					!																		
Peri	Part 365/Section 7 - Threatened & Endangered Species	0%					i																		
Environmental/Permitting	Section 106 - Historic Preservation	60%				!	l																		
men.	EGLE Permit Application Submittal	0%				! !	! !																		
io	Part 91 - Soil Erosion & Sediment Control Permit Submittal	0%				ı	ı																		
En	EGLE Issues Permit	0%				l .																			
	Lake Restoration Plan Development & Submittal	5%					i							-			- 1								
	Lake Management Plan and Implementation	0%				!	!																		
	Lege	1-	-	Current (-		Plan Dur			- 10	Complete	10 6 1				Falling be					Major Is	SUA Ence	ountered	_

Sanford Dam - Recovery



Sanford Restoration

	Sanford Lake Restoration - Timeline & Completion Status			20	21			20	22			202	23			20	24			20	25			20	26	
	Action	% Compl	Q1	Q2	Q3	Q4	Q1	Q2	Q3	Q4	Q1	Q2	Q3	Q4	Q1	Q2	Q3	Q4	Q1	Q2	Q3	Q4	Q1	Q2	Q3	
e d	Design and emergency permitting for interim stabilization project	60%																								T
has	Interim weir construction and spillway demolition	0%				i	i																			
4	Breachway closure and site restoration	0%					!																			
	Design Criteria Development	100%					i .																			Ξ
tion	Data Collection and Base Mapping	60%				1	ı																			
5	Risk Based Analysis and Spillway Capacity Design	0%				! 																				
oust	60% Engineering Design Submittal	0%				i																				
mitting Special Assessment Financing Ronstruction Recovery Special Assessment Financing Ronstruction Phase Special Assessment Financing Ronstructure Phase Special Phase	90% Engineering Design Submittal	0%				I	I .																			
ring	100% Complete Engineering Plans	0%																								
nee	Utility Coordination & Relocation	10%				i	i																			
ingi	Issue Notice to Proceed with Construction	0%				!	!																			
	Finish Construction & Fill Lake	0%				i	i																			
	USDA Environmental Impact Assessment	5%					!								:											
	Submit Prelim. Special Assessment Roll & Eng. Report to USDA	0%				! !																				
h0	USDA Approval & Obligation of Funds	0%				i	i																			
či	Submittal of Final Plans and Bidding Documents	0%				!	!																			
Financin	USDA Approval to Bid Project - Based on Final Plans & Permits	0%				<u>'</u>	i																			
ш	Bid Opening & Final Computation of Cost	0%				I	1																			
	USDA Closing Submittal	0%					!																			
	USDA Notice to Proceed & Preconstruction Meeting	0%				i	i																			
ment	Assessment Methodology Development and Communication	70%				!	!																			
E.	Special Assessment Hearing for Assessment Roll	0%				<u> </u>	;																			
sess	County Board Vote to Approve Roll	0%				I	ı																			
	Complete SAD Appeal Process	0%				l I	!																			
ecis	Operations Assessments on Winter Taxes	0%				i	i																			
	Capital Improvement Assessments on Winter Taxes	0%				!	!																			
	Part 301 - Inland Lakes & Streams Impacts	0%					1																			
	Part 303 - Wetland Impacts	0%				ĺ	i																			
ing	Part 31 - Floodplain Impacts	0%					!																			
Ħ	Part 315 - Dam Safety	40%					i																			
Pen	Part 365/Section 7 - Threatened & Endangered Species	0%				ļ .	!																			
tal/	Section 106 - Historic Preservation	60%																								
Environmental/Permi	EGLE Permit Application Submittal	0%				i	i								:				:				:			
r o	Part 91 - Soil Erosion & Sediment Control Permit Submittal	0%				!	!								:											
Envi	EGLE Issues Permit	0%				i																				
	Lake Restoration Plan Development & Submittal	5%					I _												:				:			
	Lake Management Plan and Implementation	0%				i i	1																			
	·	gend:	-	Current	_	•		Plan Dur				Task Com						Falling b						sue Enco		-

Erosion and Stabilization – Lakeshore Drive





Erosion and Stabilization – Anderson Drive





Before

Erosion and Stabilization – Anderson Drive





Before After

Erosion and Stabilization – Anderson Drive (After)



Erosion and Stabilization - Curtis Road



Before



Upcoming Meetings and Information

- Upcoming Meetings
 - Virtual Information Session October 6, 2021
 - https://www.four-lakes-taskforce-mi.com/events.html
 - Board Meeting: December 7, 2021
 - Tentative Agenda items
 - Annual Meeting
 - Review of Special Assessments
 - Computation of Costs, Methodology and Timeline
 - Project Status by Dam
 - 2021 estimated financial performance
 - 2022 Budget



Public Comment

Ground rules:

- 1. Public comment will be taken at the microphones. Commenters are allowed 2 minutes and will be asked to conclude at the end of the time.
- 2. Please form a socially distanced line when approaching the microphone.
- 3. Because of time restrictions, individuals may only make one comment.
- 4. Any commenter who is disrespectful, slanders another, is in any way inappropriate or otherwise refuses to follow the protocol will be muted.
- 5. Those who do not wish to approach the microphone may email a question to info@fourlakestaskforce.org



00:02:00



Thank you for joining us!